#### **Atlas Satellite Images**

The following pages include 17 Google Earth satellite images showing the Atlas facility, a portion of the Jordan High School campus, and a portion of the Housing Authority of the City of Los Angeles (HACLA) Jordan Downs Redevelopment at various dates between 11/30/2003 and 12/14/2019. The images from 4/16/2013 to 12/14/2019 include an overlay of a 50-foot buffer in yellow around the high school within the Atlas Facility.



# Atlas 1/19/2005

### Legend



A N

200 ft

Jordan High School

Atlas Facility



Image © 2020 Maxar Technologies



# Atlas Buffer 8/11/2013

#### Legend

0

0



HACLA's Jordan Downs Redevelopment

Jordan High School




Image © 2020 Maxar Technologies




## Atlas Buffer 2/18/2015

#### Legend

0

0



HACLA's Jordan Downs Redevelopment

Jordan High School







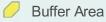




## Atlas Buffer 7/22/2017

### Legend

Atlas Facility



HACLA's Jordan Downs Redevelopment

Jordan High School

Google Earth

Image © 2020 Maxar Technologies

A N

# Atlas Buffer 10/22/2017

### Legend

0

0



HACLA's Jordan Downs Redevelopment

Jordan High School

